### **Board of Commissioners**

75 Langley Drive • Lawrenceville, GA 30046-6935 770.822.7000 • www.gwinnettcounty.com



### Unofficial

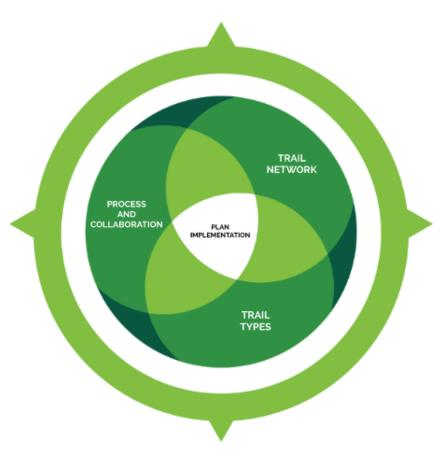
# Informal Briefing Minutes Tuesday, February 20, 2018 - 10:30 AM

Present: Charlotte J. Nash, Jace Brooks, Lynette Howard, Tommy Hunter, John Heard

I. County Administration

Gwinnett Countywide Trails Master Plan Cristina Pastore, Project Manager with Kimley-Horn, provided a draft Executive Summary of the Gwinnett Countywide Trails Master Plan. No Official Action Taken.





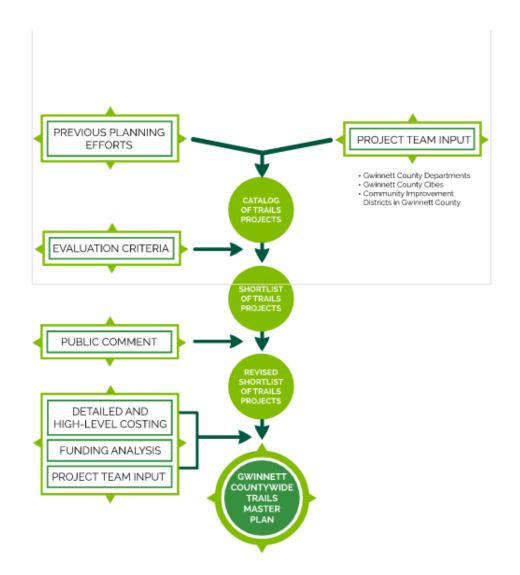


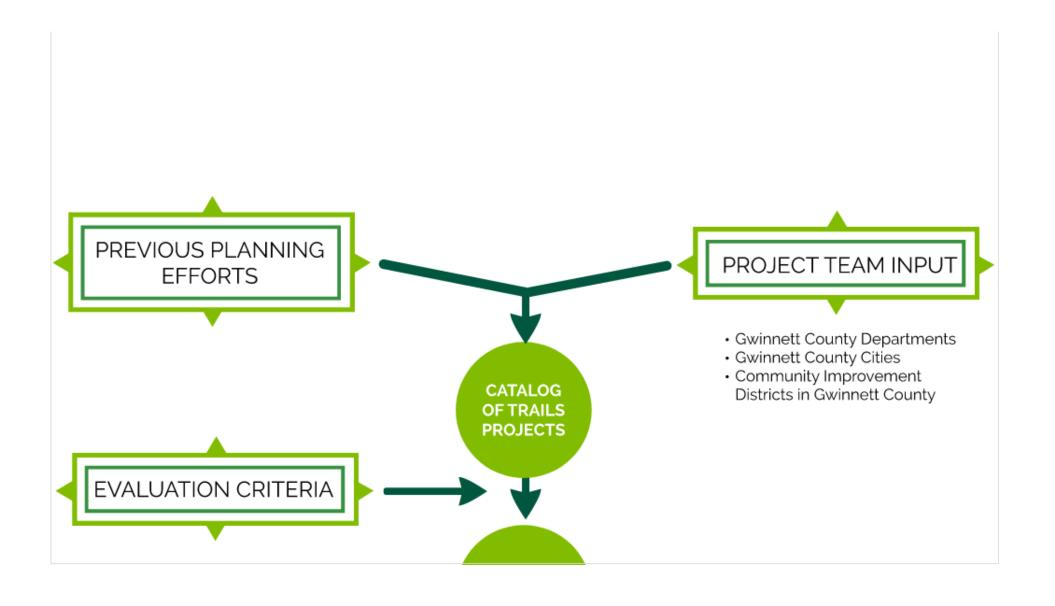


- Board of Commissioners and County Administrator's Office
- County Departments
- Cities
- Community Improvement Districts
- General Public
- Consultant Team

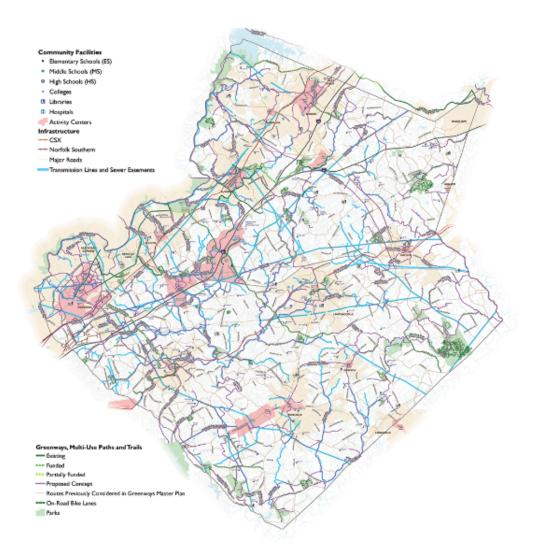


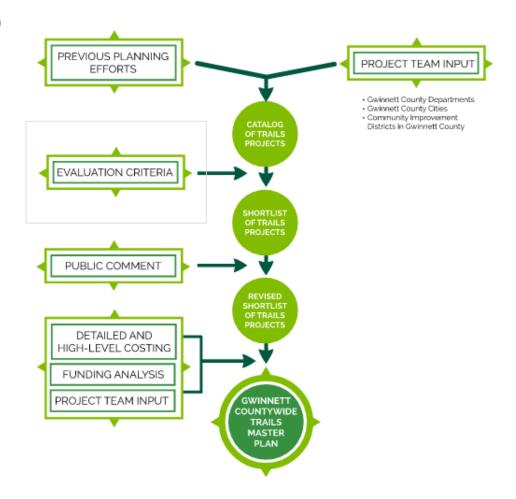






# CATALOG OF TRAIL PROJECTS

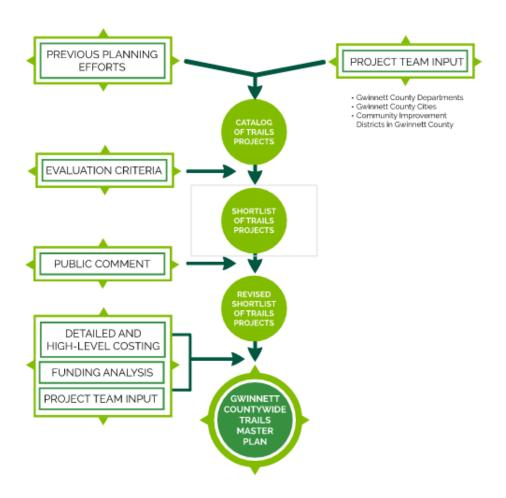




# EVALUATION CRITERIA

# **EVALUATION CRITERIA**

	TRANSPORTATION	HYBRID	RECREATIONAL
LEVEL 1 EVALUATION CRITERIA	125	125	95
Linear alignment, roadway ROW	10	5	
Connectivity to activity centers	10	5	
Population within a half mile	10	10	
Proximity to transit	10	5	
Regional connectivity	10	10	10
Economic development opportunity	10	10	10
Targeted or disadvantaged populations within a half mile	10	10	10
Proximity to community resources (schools, libraries, community centers, hospitals, senior centers, historic sites)	10	10	10
MetroQuest public input	5	5	5
Feasibility/constructability - Level 1 (topo)	10	10	10
Proximity to existing or funded project	10	10	10
Connectivity to adjacent city or CID	10	10	
Proximity to parks and open green spaces		10	10
Use of stream buffers, wetlands, floodplains		5	10
Projects with County momentum	10	10	10






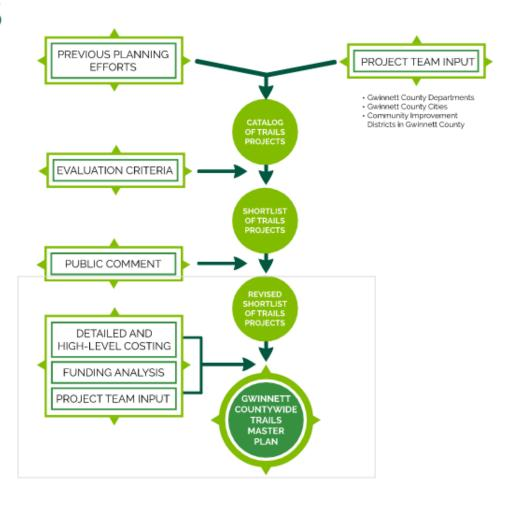
# TRAILS CONSIDERED FOR PUBLIC INPUT

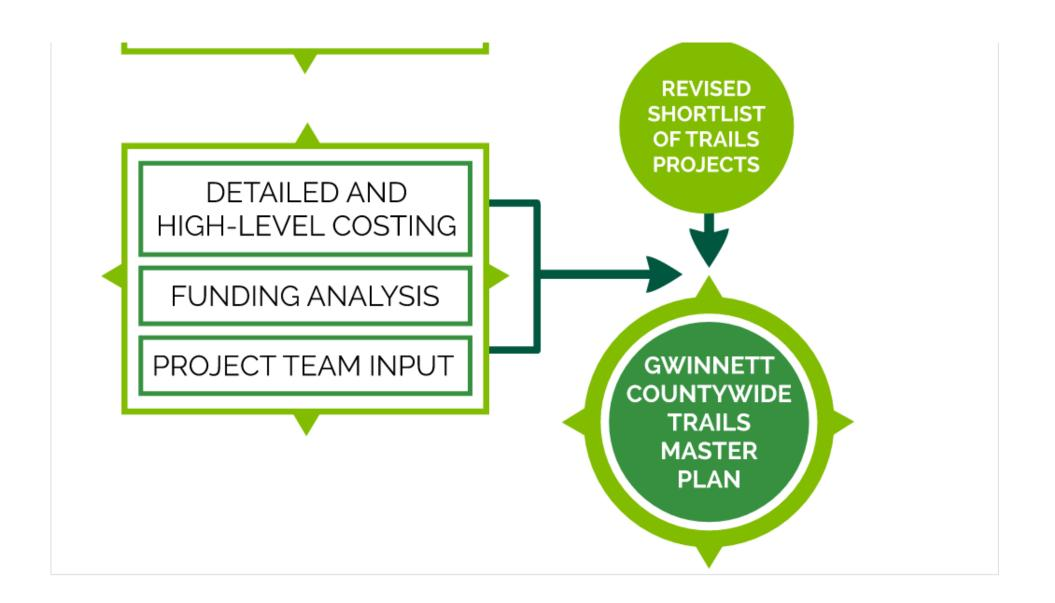


# PUBLIC RANKING OF SELECTED TRAILS

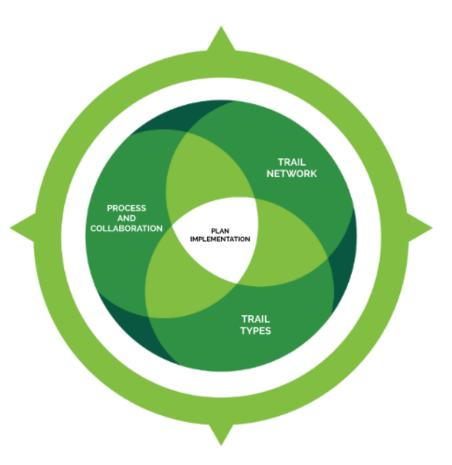
### HOW DO YOU RATE SOME PROPOSED GWINNETT BIKE/PEDESTRIAN TRAILS?













Two basic types of trails are proposed for the Gwinnett County network: off-road and side paths.



# **OFF-ROAD**

- · Concrete paving
- · Timber bridge and boardwalks
- · Concrete wall with handrails
- Signalized roadway crossings or grade separation
- · Minimal locations with lighting
- Trailhead signage, wayfinding signage, mile markers
- Restrooms and/or parking in key locations
- Construction cost per mile: \$3.2 3.5M





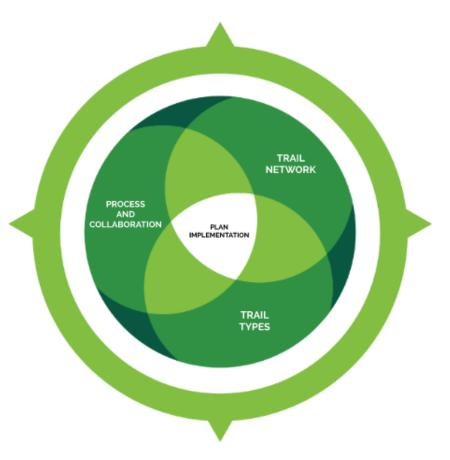
# SIDE PATH

- Typically asphalt paving
- · Concrete wall with handrails
- Signalized roadway crossings or grade separations
- Lighting with luminaires
- Trailhead signage, wayfinding signage, mile markers
- Restrooms and/or parking in key locations
- Construction cost per mile: \$2.4-2.5M











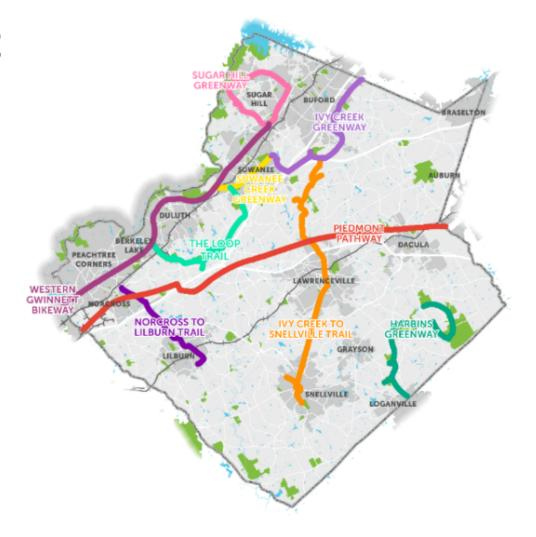


The Countywide Trails Master Plan is an overall vision for bicycle and pedestrian facilities in Gwinnett County.



SPOTLIGHT PROJECTS

# SIGNATURE TRAILS



### COMPLETE TRAIL NETWORK





### **SPOTLIGHT PROJECTS**

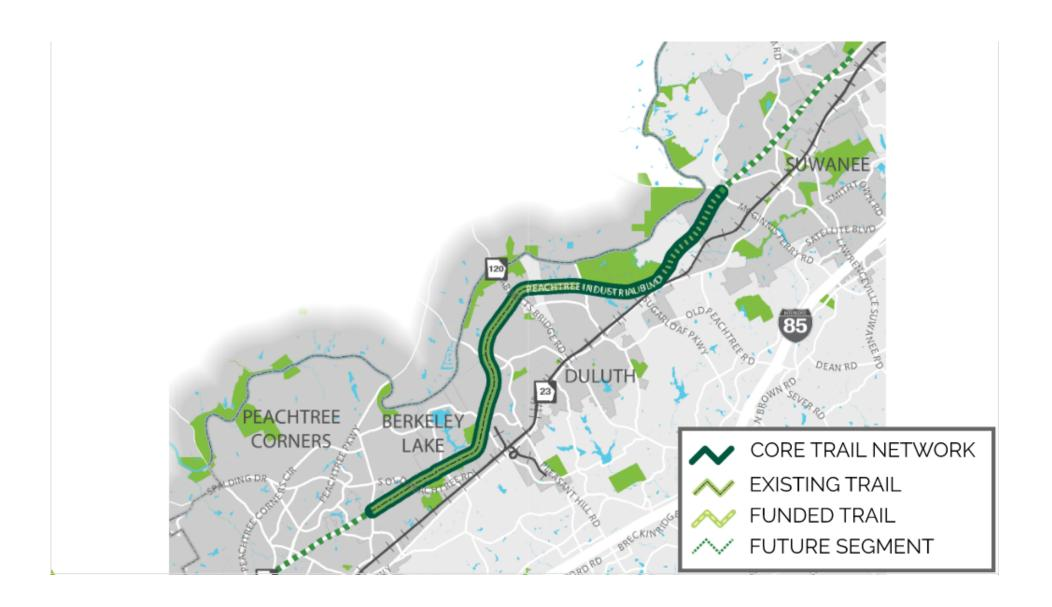
These Spotlight Projects illustrate the County's ability to catalyze bicycle/ pedestrian "wins" for the community and were identified based on the planning team's analysis of facilities that will serve a significant portion of the County while being more feasible to implement than some larger-scale trails.

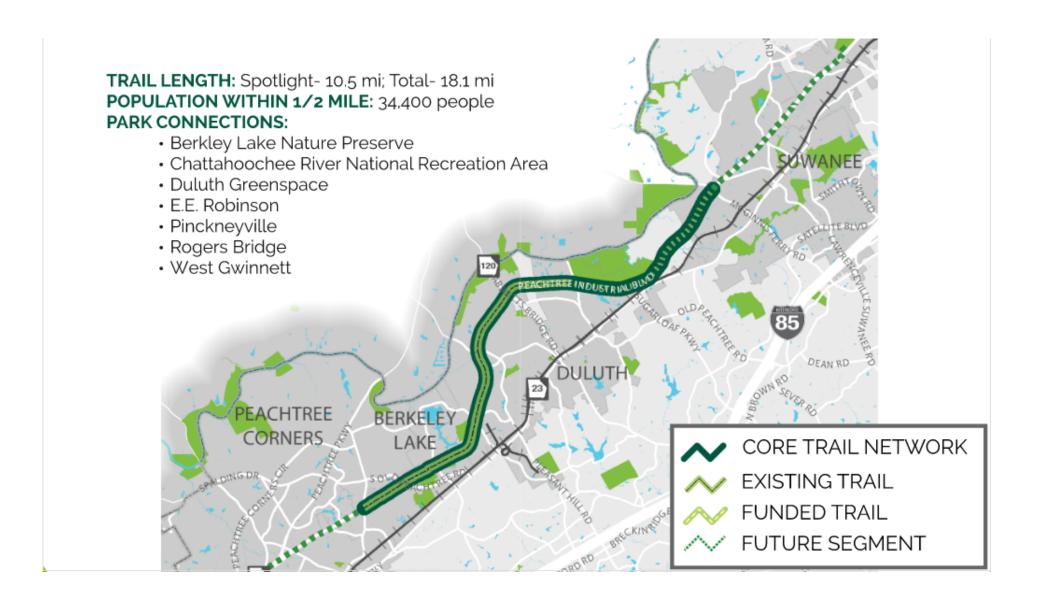
WESTERN **GWINNETT BIKEWAY** 

**HARBINS GREENWAY** 

# Western Gwinnett Bikeway

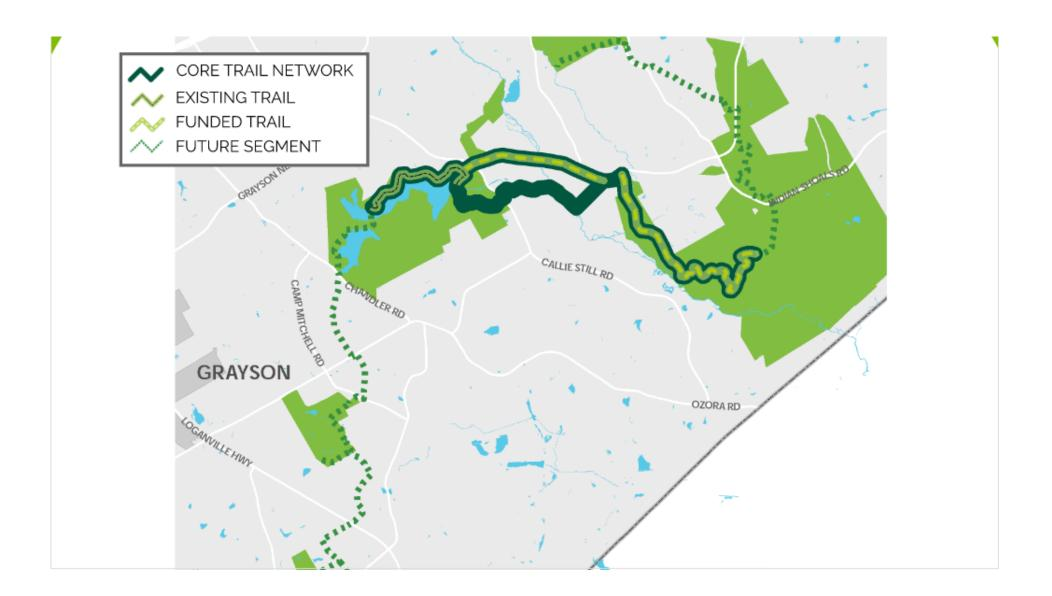


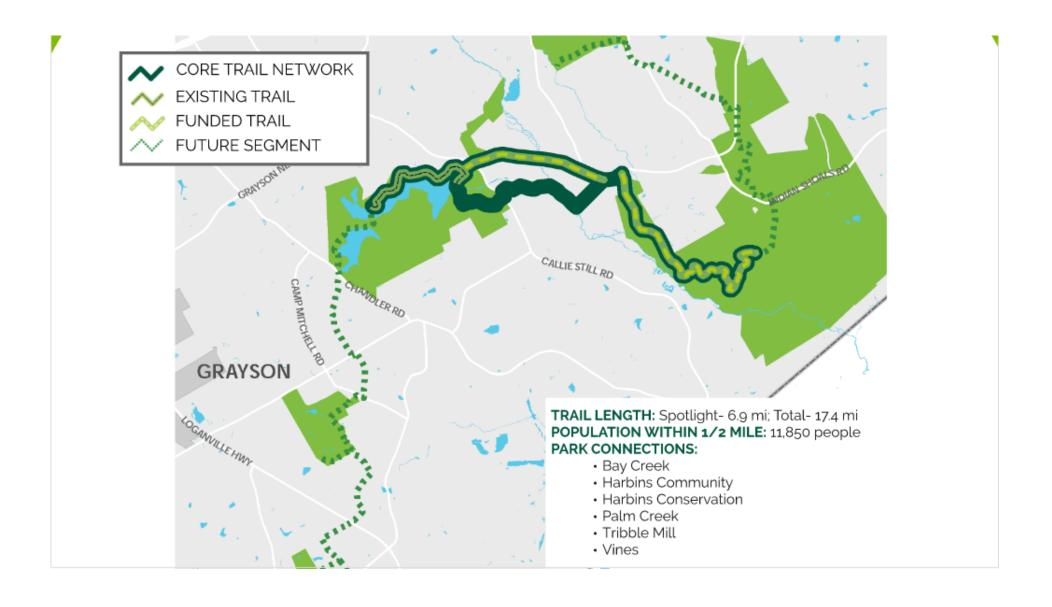




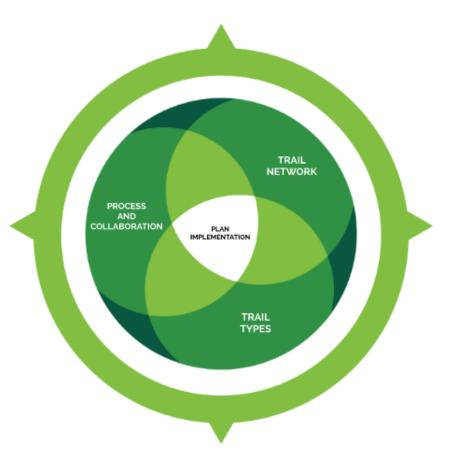
# Harbins Greenway









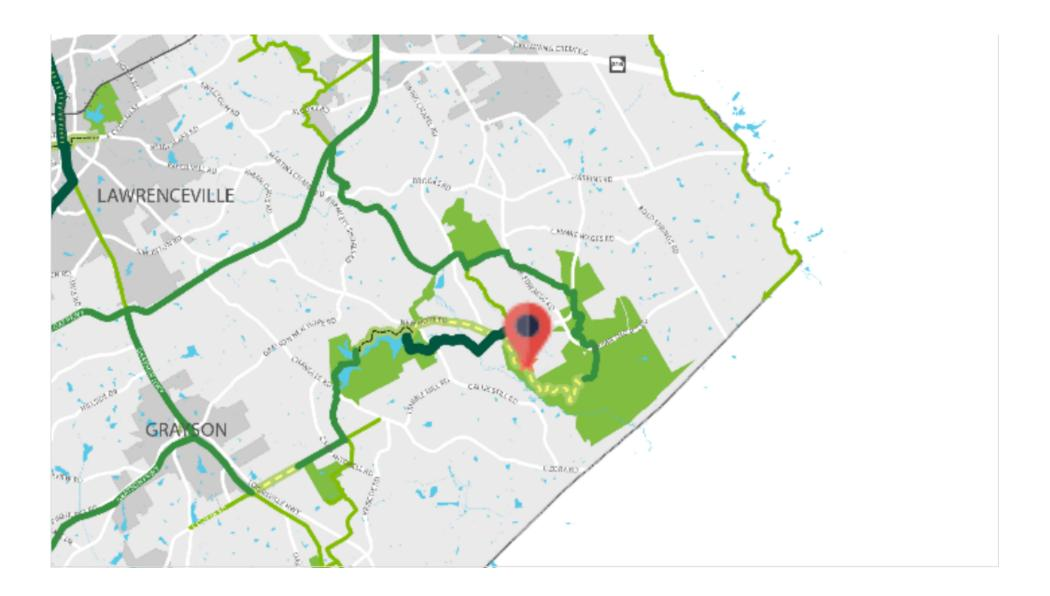




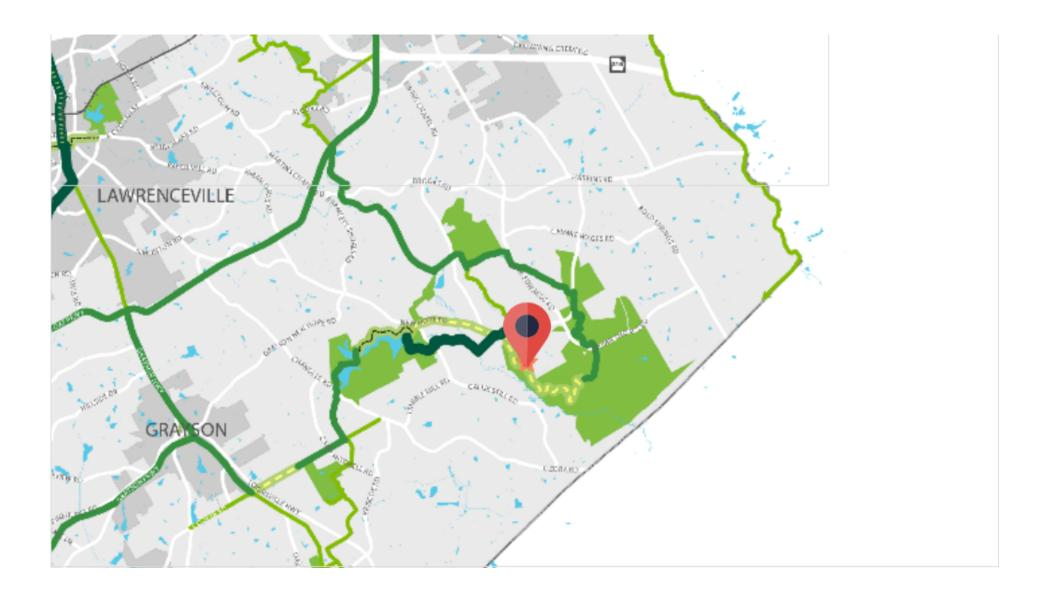


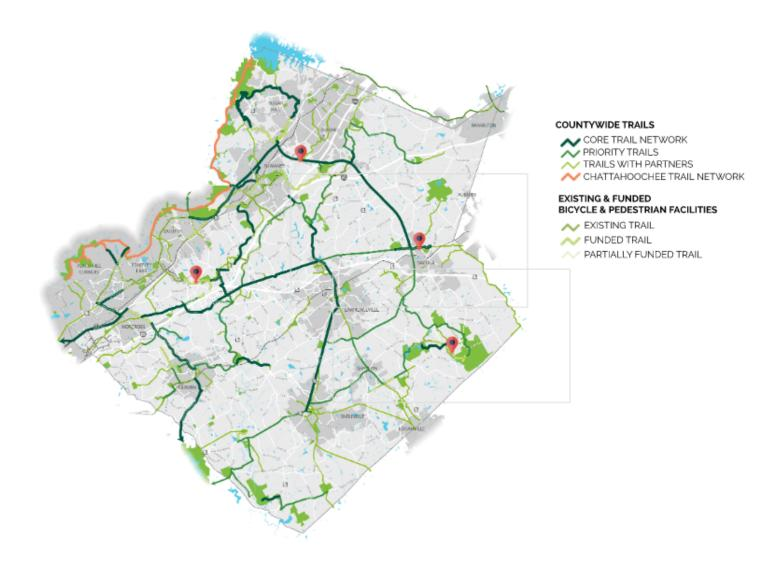


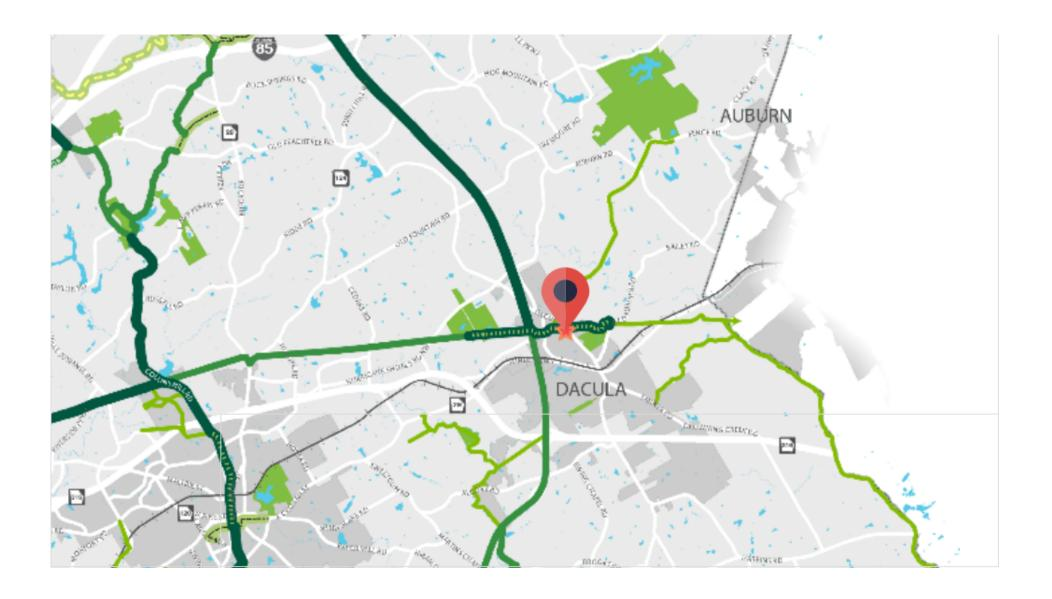




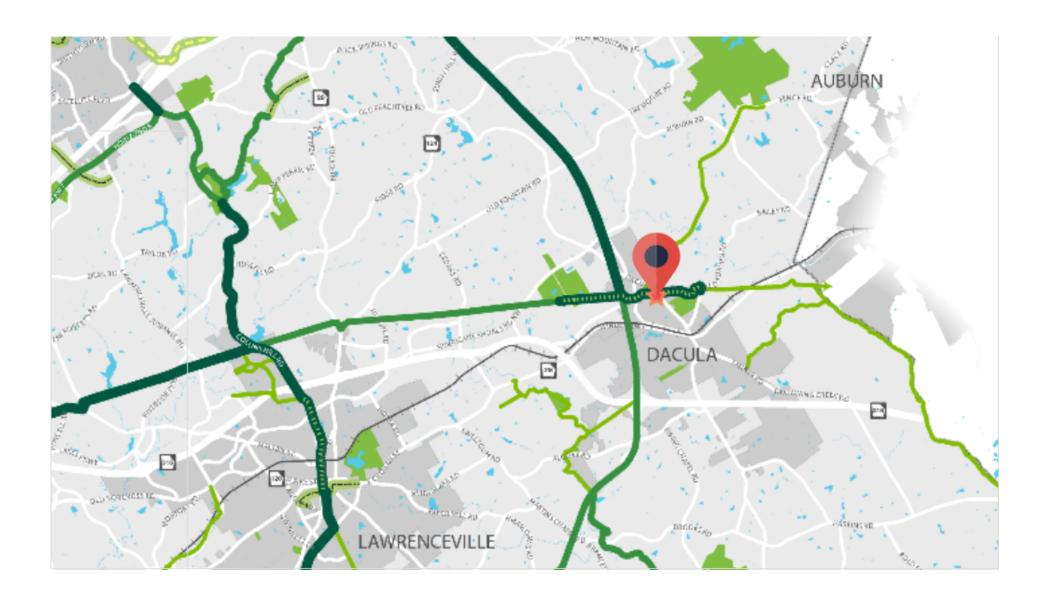














### COUNTYWIDE TRAILS

CORE TRAIL NETWORK PRIORITY TRAILS

TRAILS WITH PARTNERS

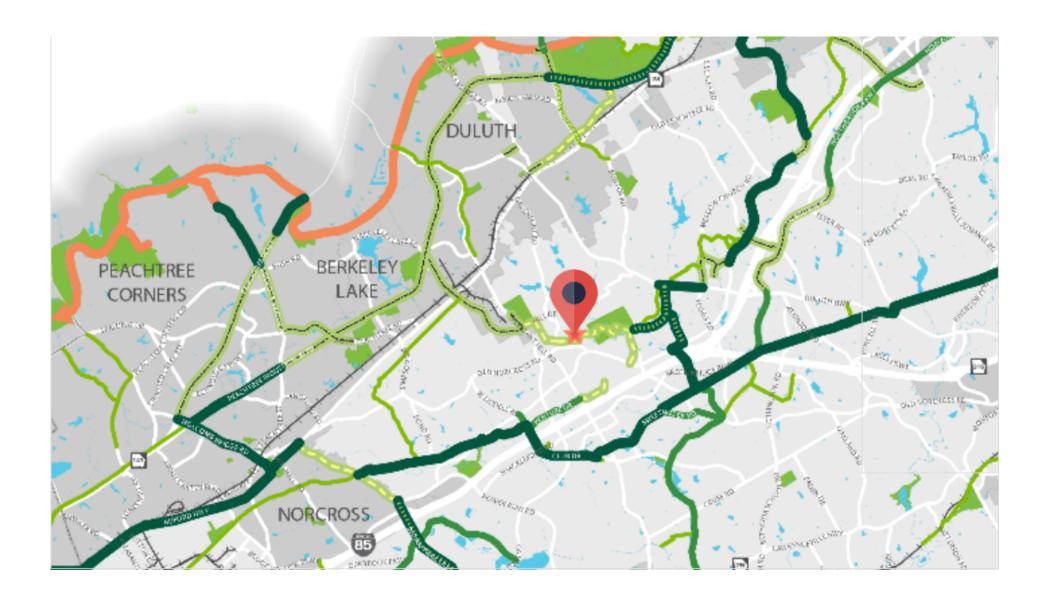
CHATTAHOOCHEE TRAIL NETWORK

#### EXISTING & FUNDED **BICYCLE & PEDESTRIAN FACILITIES**

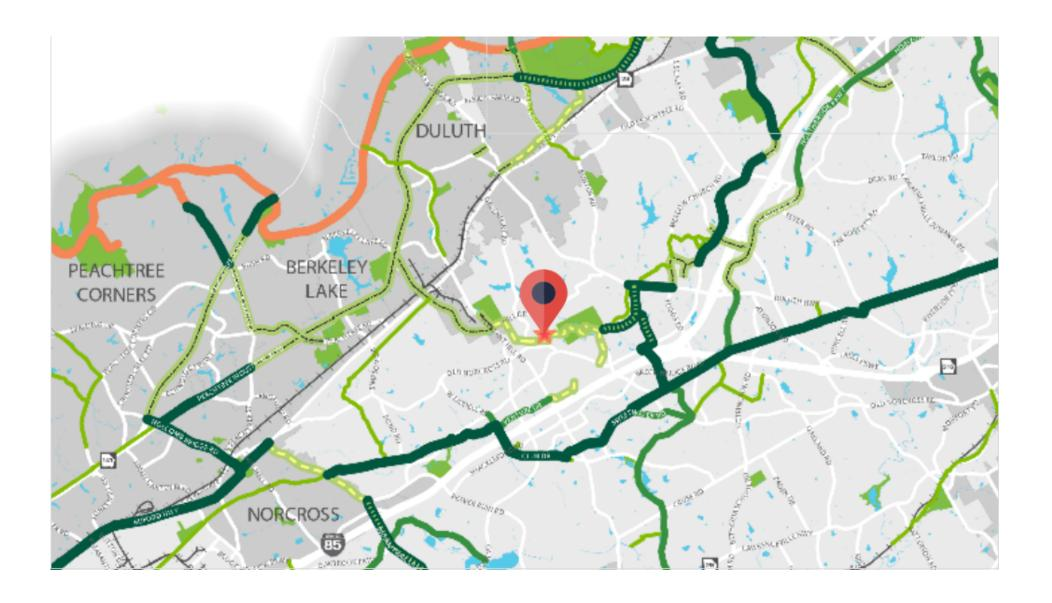
EXISTING TRAIL

FUNDED TRAIL

✓ PARTIALLY FUNDED TRAIL









### COUNTYWIDE TRAILS

CORE TRAIL NETWORK PRIORITY TRAILS

TRAILS WITH PARTNERS

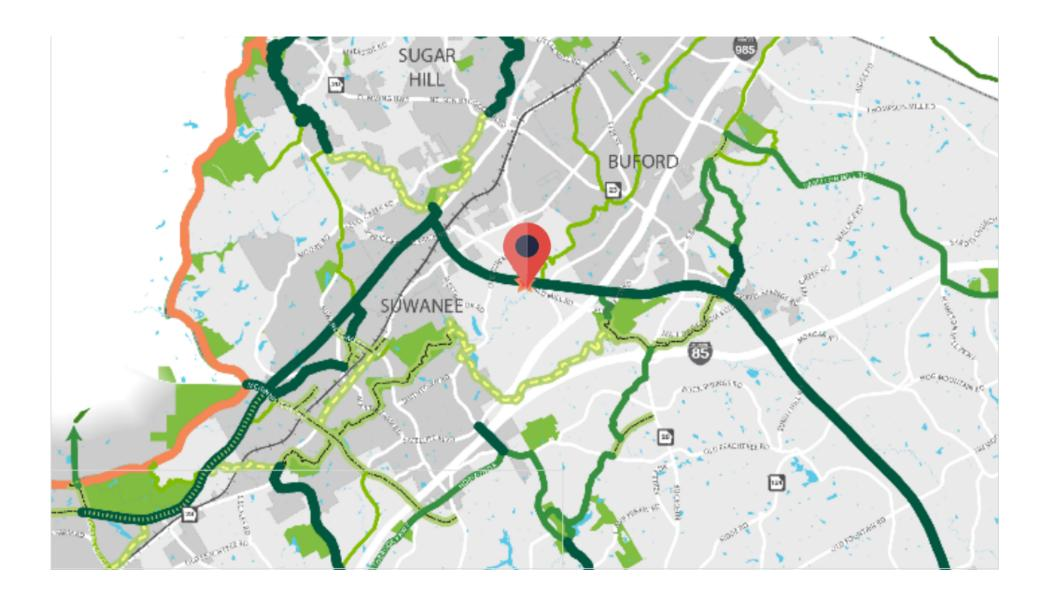
CHATTAHOOCHEE TRAIL NETWORK

### EXISTING & FUNDED BICYCLE & PEDESTRIAN FACILITIES

EXISTING TRAIL

FUNDED TRAIL

✓ PARTIALLY FUNDED TRAIL





### **ADVERTISING**



### MILE MARKER

Installed along trail to help users determine the distance they have traversed on the facility



#### ROADSIDE SIGNAGE

Placed along roadways that run parallel to trails (typically where the trail system is visible from the roadway) to help call attention to the trail facility



### DIRECTIONAL SIGNAGE

Used along trails to help guide user to points of interests, amenities, nearby cross-streets, or other destinations



### **EMBLEMS**

Incorporated into wayfinding amenities of partner organizations to designate the segment as part of the County's system: depending on the partner's design, may be metal or full-color emblem



### **BANNERS**

Hung from light posts or other tall structures to help build system identity



## MILE MARKER

Installed along trail to help users determine the distance they have traversed on the facility



## ROADSIDE SIGNAGE

Placed along roadways that run parallel to trails (typically where the trail system is visible from the roadway) to help call attention to the trail facility



## DIRECTIONAL SIGNAGE

Used along trails to help guide user to points of interests, amenities, nearby cross-streets, or other destinations





### **EMBLEMS**

Incorporated into wayfinding amenities of partner organizations to designate the segment as part of the County's system; depending on the partner's design, may be metal or full-color emblem



# **BANNERS**

Hung from light posts or other tall structures to help build system identity

### **ADVERTISING**



### MILE MARKER

Installed along trail to help users determine the distance they have traversed on the facility



#### ROADSIDE SIGNAGE

Placed along roadways that run parallel to trails (typically where the trail system is visible from the roadway) to help call attention to the trail facility



### DIRECTIONAL SIGNAGE

Used along trails to help guide user to points of interests, amenities, nearby cross-streets, or other destinations



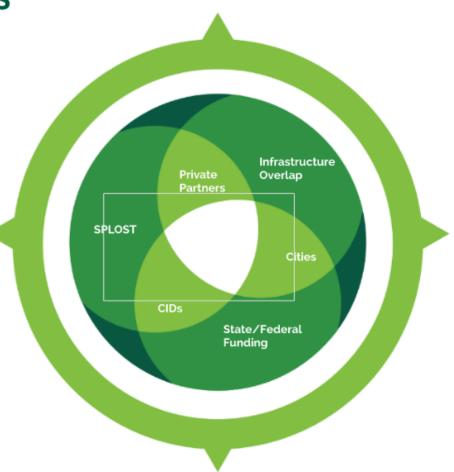
### **EMBLEMS**

Incorporated into wayfinding amenities of partner organizations to designate the segment as part of the County's system: depending on the partner's design, may be metal or full-color emblem



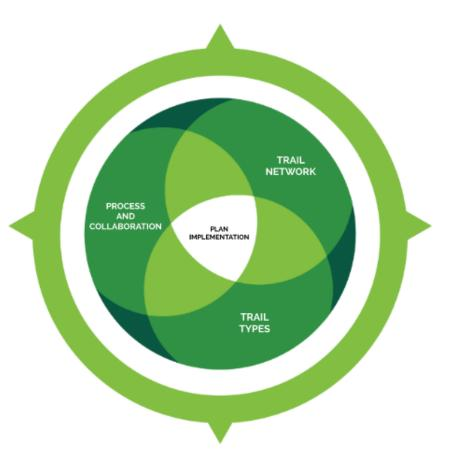
### **BANNERS**

Hung from light posts or other tall structures to help build system identity OPPORTUNITIES FOR FUNDING PARTNERSHIPS









"Note: Slides used for transitions (which appear as blank pages upon export) have been removed from this file for ease of viewing. Therefore, some page numbers may appear that they are missing; however they were intentionally left out of this PDF."